Water for Southwest Georgia's Future: An Informational Program for Local Leaders

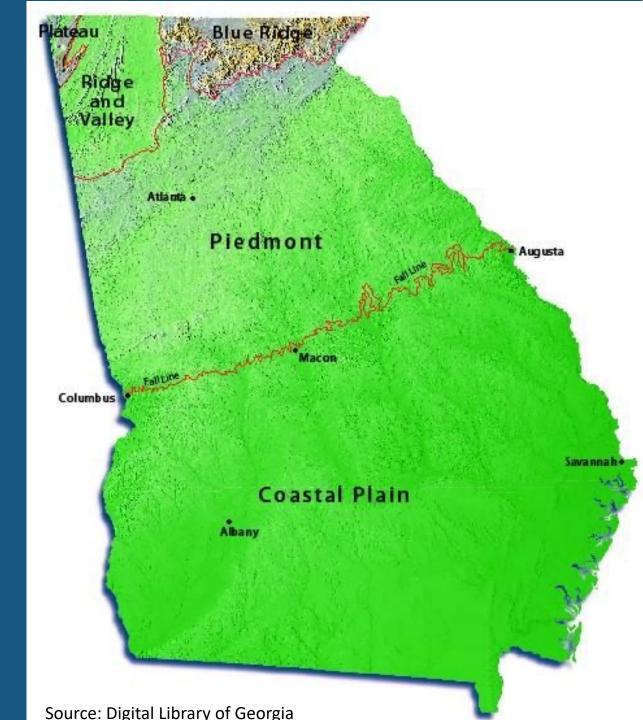


Camilla, Georgia | September 27, 2022

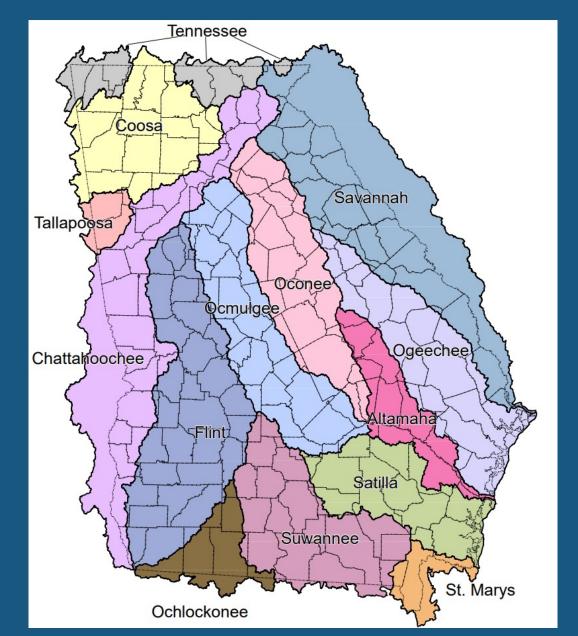
Indicate the following on your map:

- The county you live in
- The fall line
- The major river basin you live in
- What is upstream (major cities, other river basins, etc)? What is downstream? Why does this matter?
- The area of the state where <u>surface water</u> is used most for water supply
- The area of the state where <u>groundwater</u> is used most for water supply
- Name the source of *your* drinking water
- Name your water planning region
- When was the last time your region had a major drought?

Georgia's Fall line

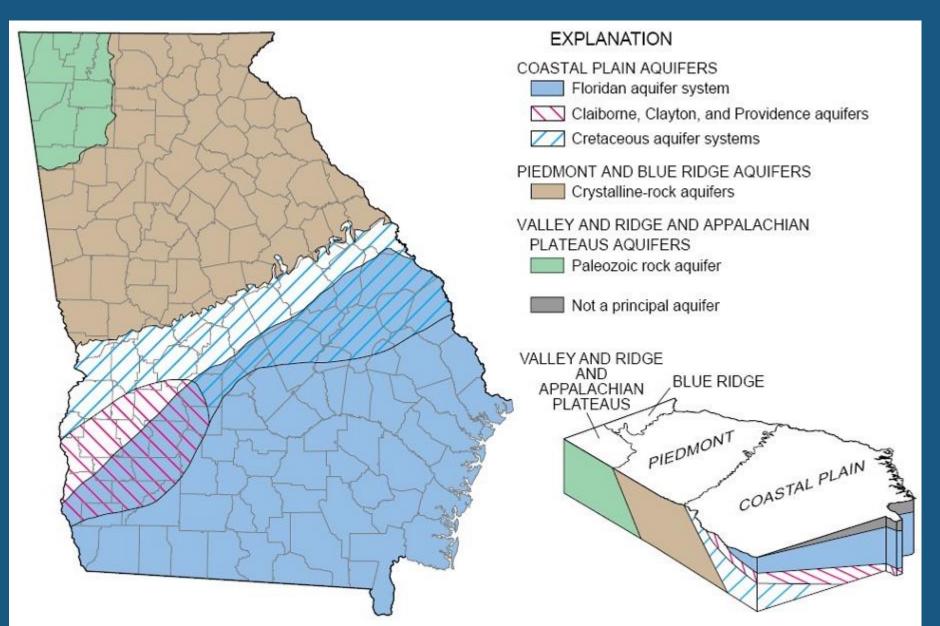


River Basins

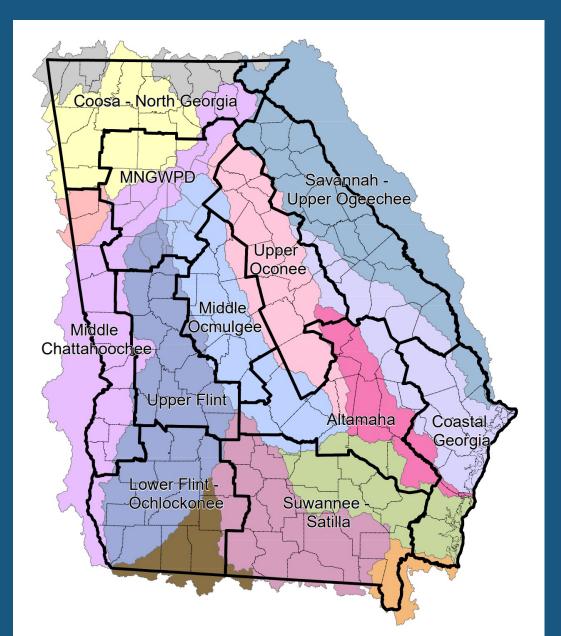


Source: GA EPD

Aquifers and Groundwater Use



Water Planning Regions

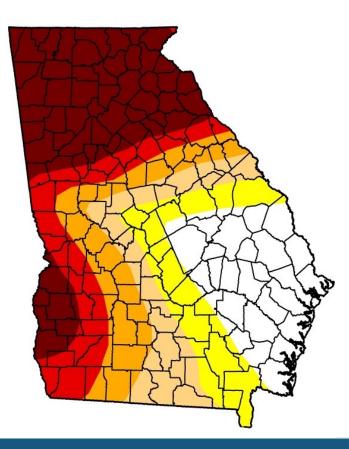


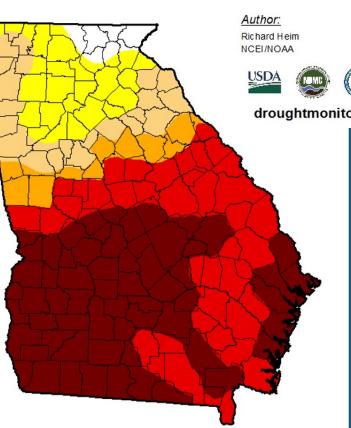
Source: GA EPD

Significant Georgia Droughts

September 2007

June 2011







The Drought Monitor focuses on broad-scale conditions. Local conditions may vary. See accompanying text summary for forecast statements.



droughtmonitor.unl.edu